



GRAIG ROAD, GODRE'R GRAIG, SA9 2NY

Client Ref: 7234e02_Godre_r_Graig_PO8543_BC

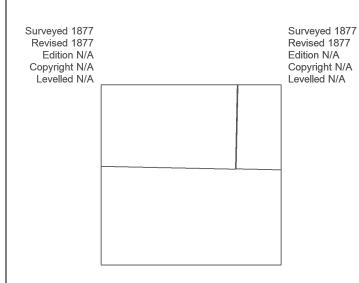
Report Ref: ESP-6431559_SS_1_2 **Grid Ref:** 273998, 208280

Map Name: County Series

Map date: 1877

Scale: 1:10,560

Printed at: 1:10,560





Produced by Groundsure Insights www.groundsure.com



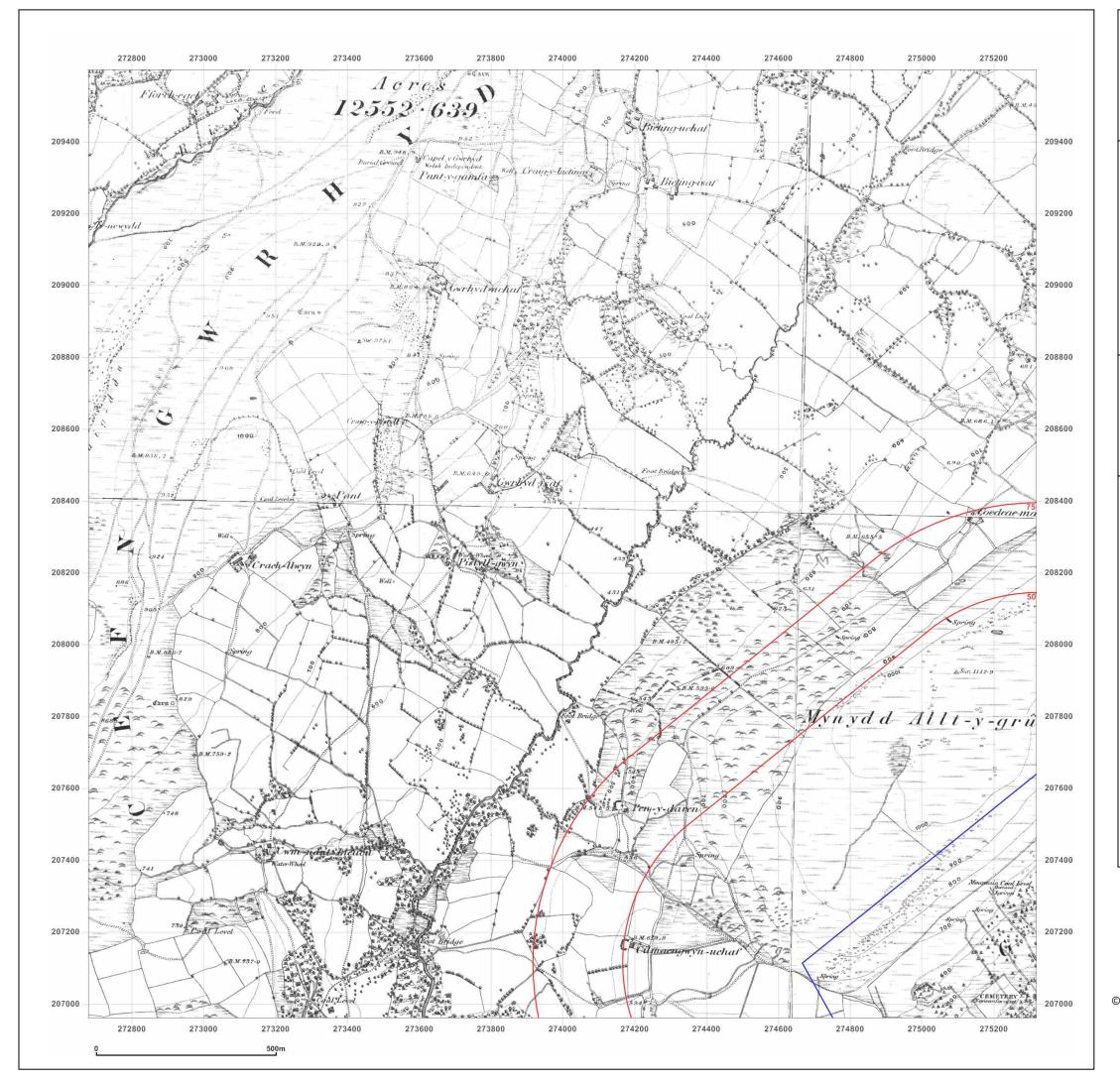
Supplied by:

http://www.earthsciencepartnership.co.uk enquiries@earthsciencepartnership.com

© Crown copyright and database rights 2018 Ordnance Survey 100035207

Production date: 30 October 2019

Map legend available at:





GRAIG ROAD, GODRE'R GRAIG, SA9 2NY

Client Ref: 7234e02_Godre_r_Graig_PO8543_BC

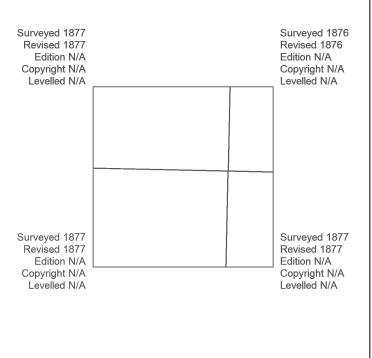
Report Ref: ESP-6431559_SS_1_2
Grid Ref: 273998, 208280

Map Name: County Series

Map date: 1876-1877

Scale: 1:10,560

Printed at: 1:10,560





Produced by Groundsure Insights www.groundsure.com



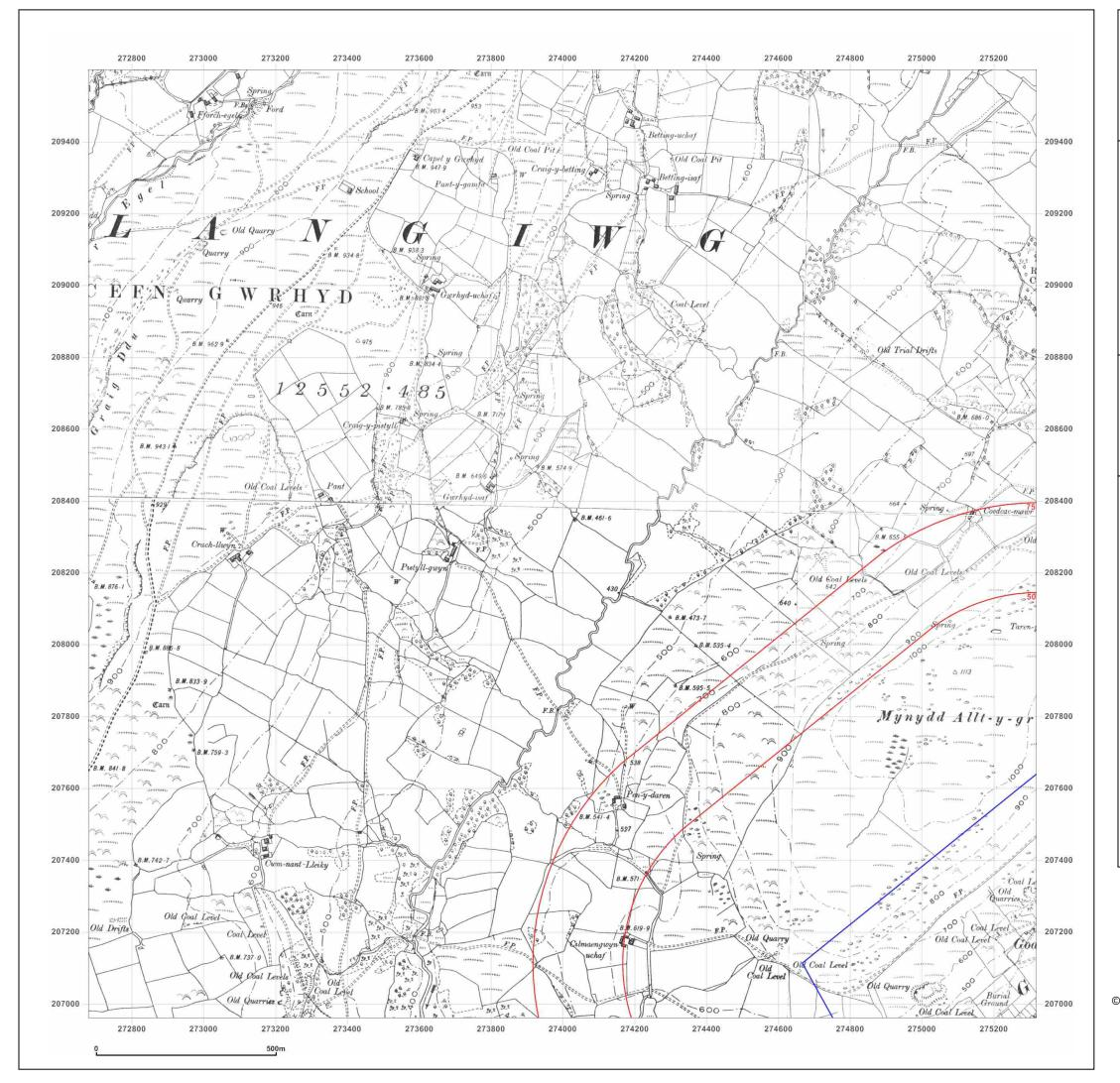
Supplied by:

http://www.earthsciencepartnership.co.uk enquiries@earthsciencepartnership.com

© Crown copyright and database rights 2018 Ordnance Survey 100035207

Production date: 30 October 2019

Map legend available at:





GRAIG ROAD, GODRE'R GRAIG, SA9 2NY

Client Ref: 7234e02_Godre_r_Graig_PO8543_BC

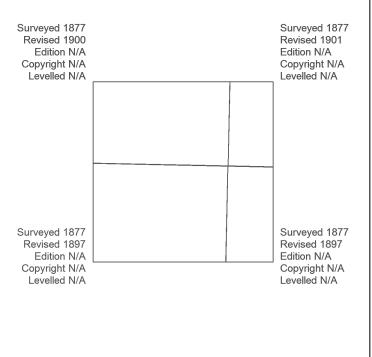
Report Ref: ESP-6431559_SS_1_2 **Grid Ref:** 273998, 208280

Map Name: County Series

Map date: 1897-1901

Scale: 1:10,560

Printed at: 1:10,560





Produced by Groundsure Insights www.groundsure.com



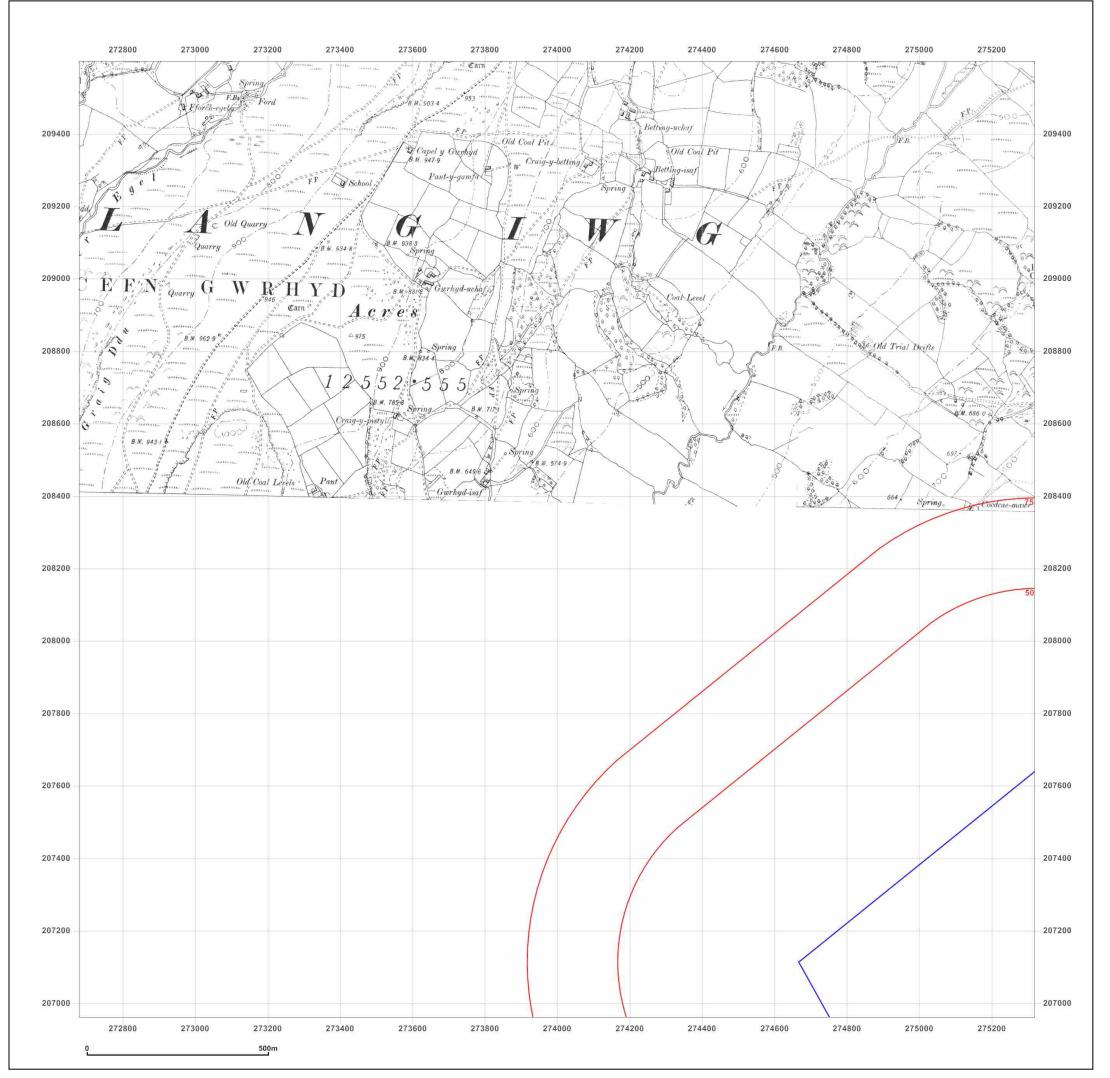
Supplied by:

http://www.earthsciencepartnership.co.uk enquiries@earthsciencepartnership.com

© Crown copyright and database rights 2018 Ordnance Survey 100035207

Production date: 30 October 2019

Map legend available at:





GRAIG ROAD, GODRE'R GRAIG, SA9 2NY

Client Ref: 7234e02_Godre_r_Graig_PO8543_BC

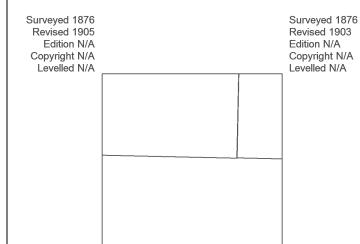
Report Ref: ESP-6431559_SS_1_2 **Grid Ref:** 273998, 208280

Map Name: County Series

Map date: 1903-1905

Scale: 1:10,560

Printed at: 1:10,560





Produced by Groundsure Insights www.groundsure.com



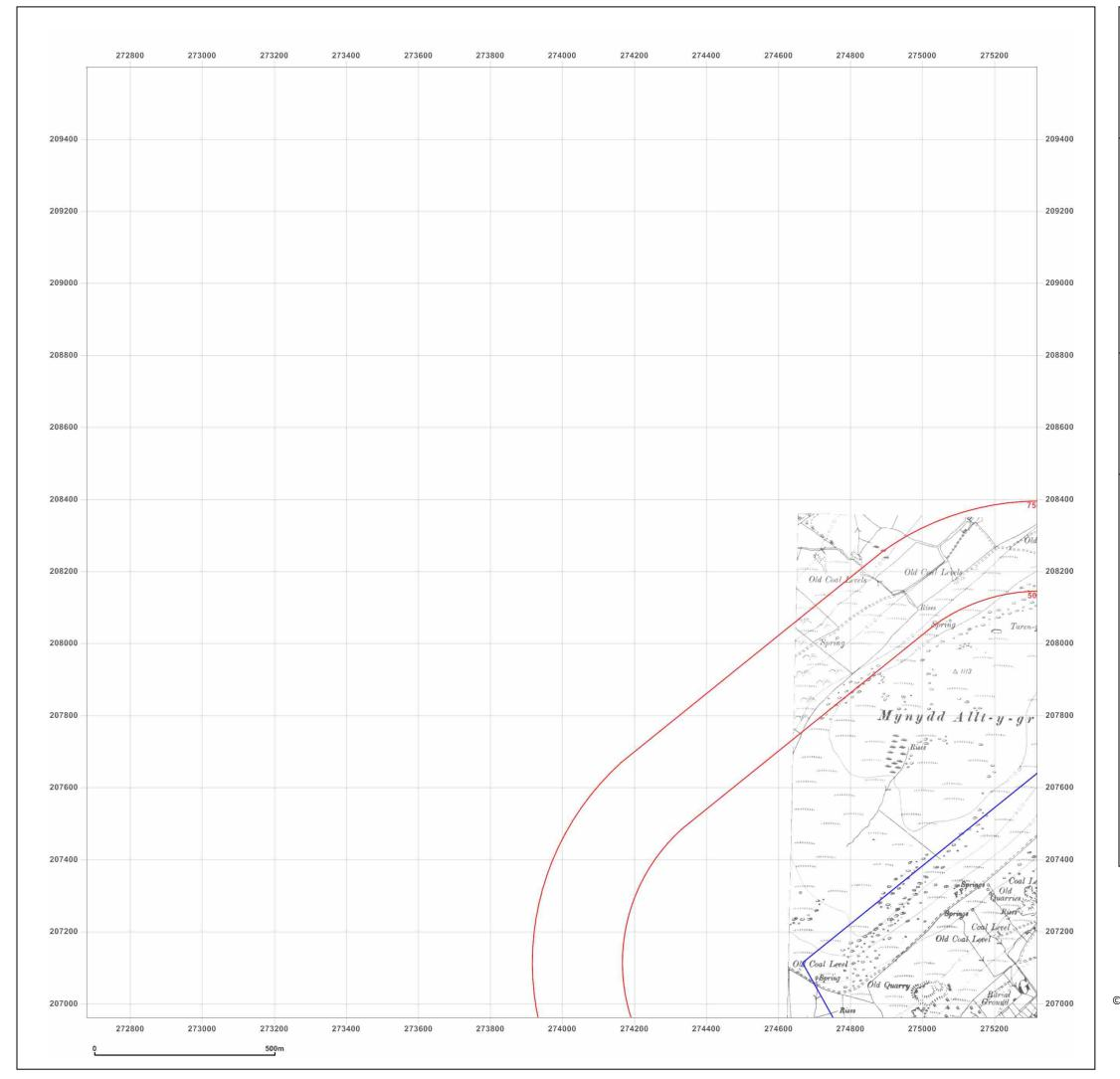
Supplied by:

http://www.earthsciencepartnership.co.uk enquiries@earthsciencepartnership.com

© Crown copyright and database rights 2018 Ordnance Survey 100035207

Production date: 30 October 2019

Map legend available at:





GRAIG ROAD, GODRE'R GRAIG, SA9 2NY

Client Ref: 7234e02_Godre_r_Graig_PO8543_BC

Report Ref: ESP-6431559_SS_1_2

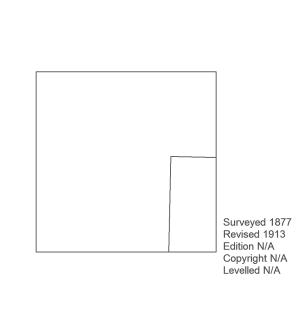
Grid Ref: 273998, 208280

Map Name: County Series

Map date: 1913

Scale: 1:10,560

Printed at: 1:10,560





Produced by Groundsure Insights www.groundsure.com



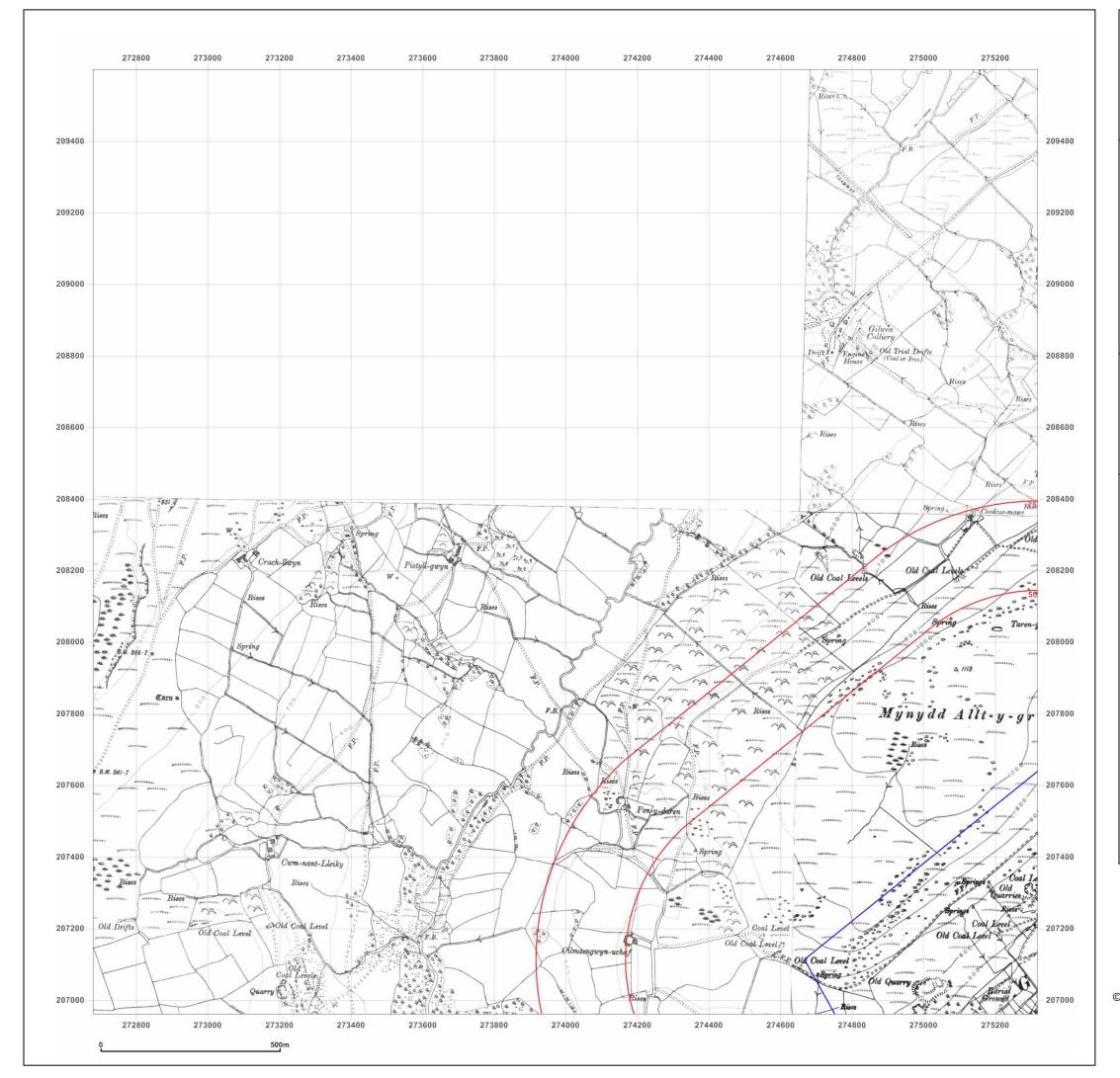
Supplied by: http://www.earthsciencepartnership.co.uk

enquiries@earthsciencepartnership.com

© Crown copyright and database rights 2018 Ordnance Survey 100035207

Production date: 30 October 2019

Map legend available at:





GRAIG ROAD, GODRE'R GRAIG, SA9 2NY

Client Ref: 7234e02_Godre_r_Graig_PO8543_BC

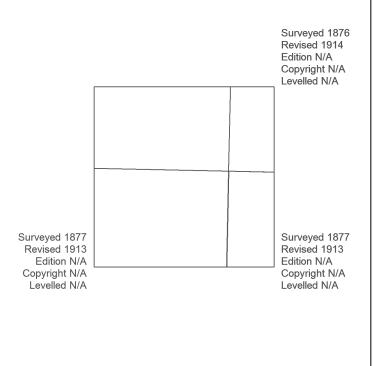
Report Ref: ESP-6431559_SS_1_2 **Grid Ref:** 273998, 208280

Map Name: County Series

Map date: 1913-1914

Scale: 1:10,560

Printed at: 1:10,560





Produced by Groundsure Insights www.groundsure.com



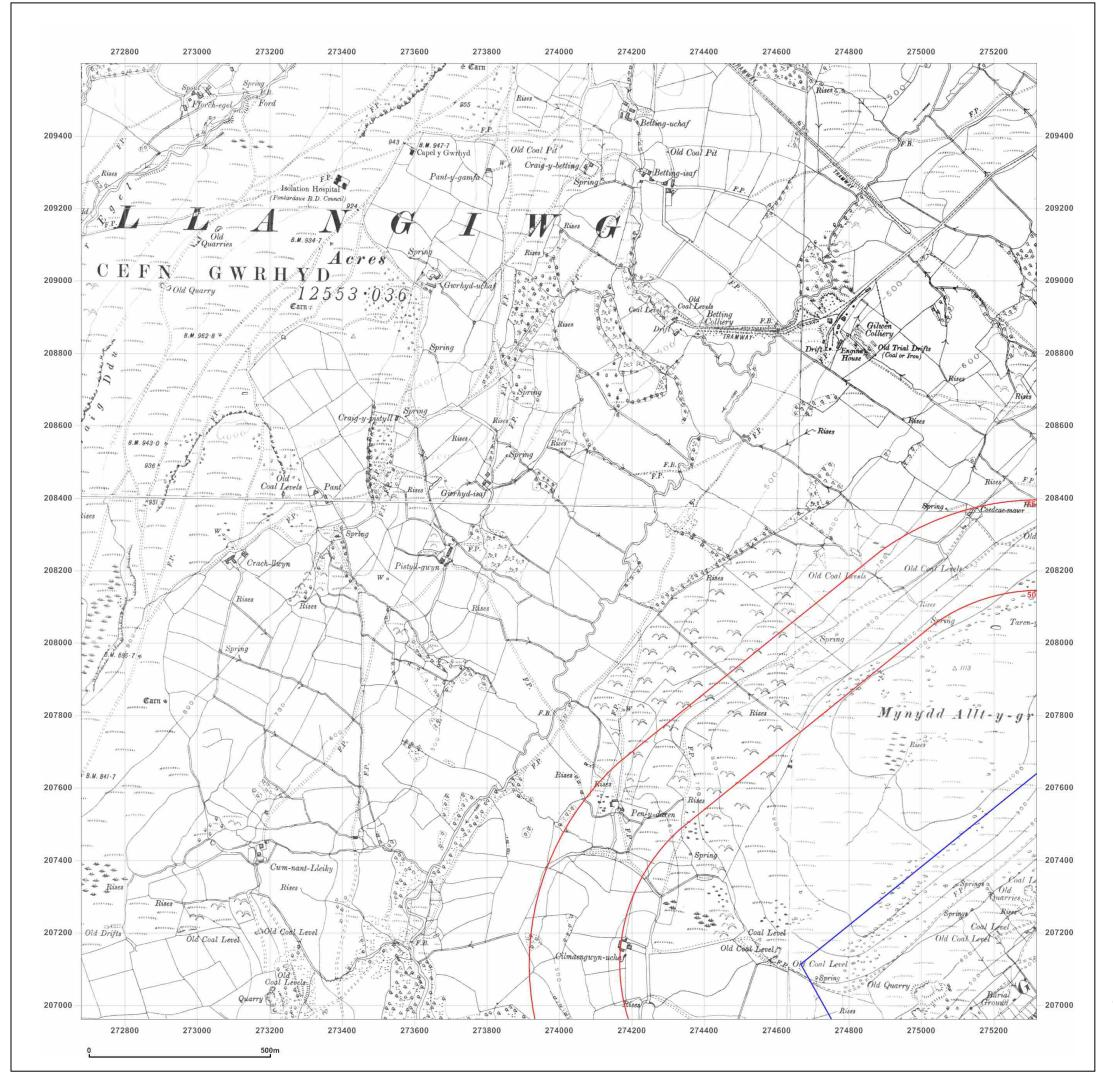
Supplied by:

http://www.earthsciencepartnership.co.uk enquiries@earthsciencepartnership.com

© Crown copyright and database rights 2018 Ordnance Survey 100035207

Production date: 30 October 2019

Map legend available at:





GRAIG ROAD, GODRE'R GRAIG, SA9 2NY

Client Ref: 7234e02_Godre_r_Graig_PO8543_BC

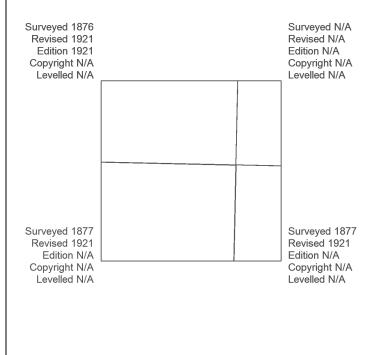
Report Ref: ESP-6431559_SS_1_2 **Grid Ref:** 273998, 208280

Map Name: County Series

Map date: 1921

Scale: 1:10,560

Printed at: 1:10,560





Produced by Groundsure Insights www.groundsure.com



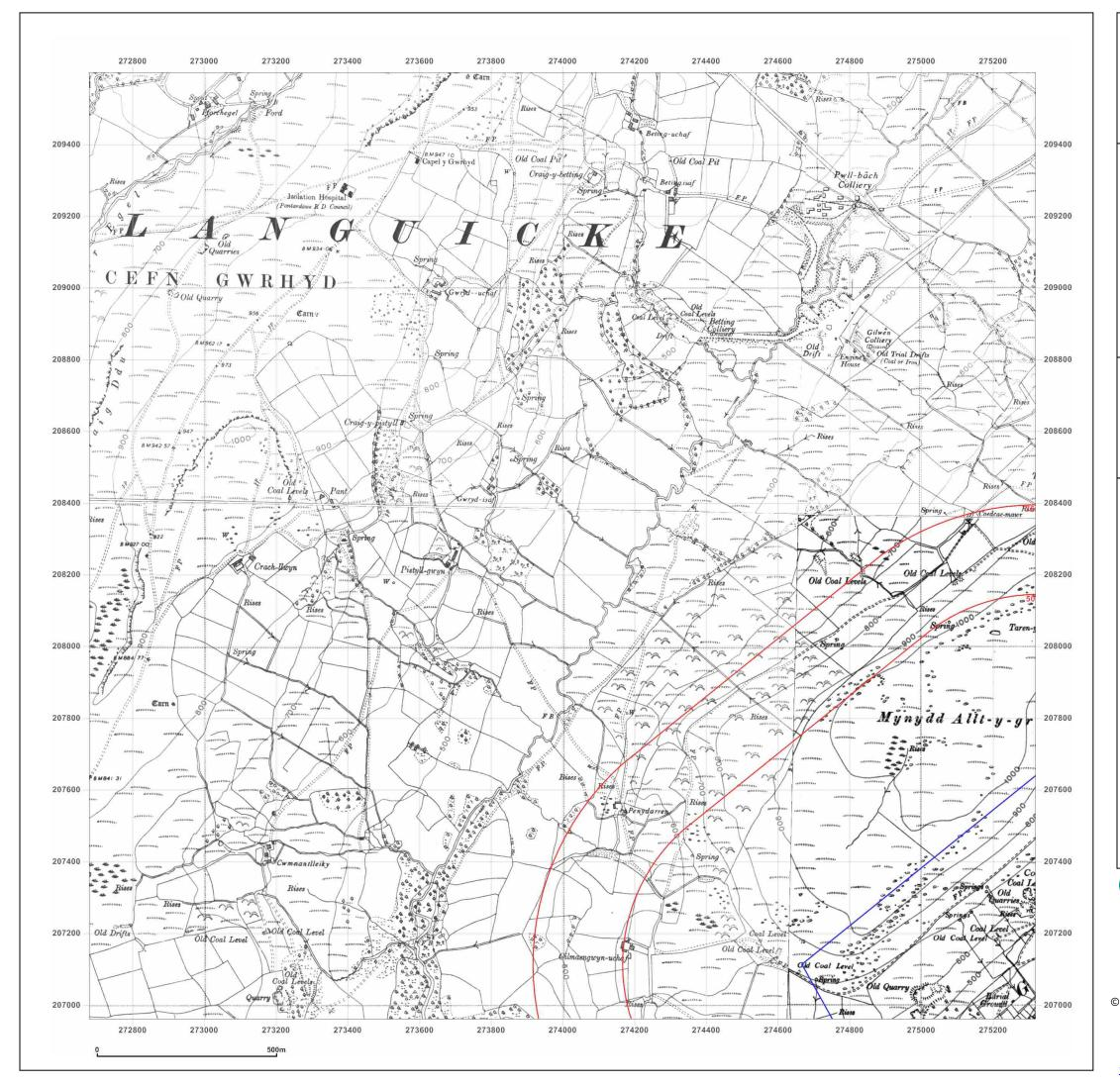
Supplied by:

http://www.earthsciencepartnership.co.uk enquiries@earthsciencepartnership.com

© Crown copyright and database rights 2018 Ordnance Survey 100035207

Production date: 30 October 2019

Map legend available at:





GRAIG ROAD, GODRE'R GRAIG, SA9 2NY

Client Ref: 7234e02_Godre_r_Graig_PO8543_BC

Report Ref: ESP-6431559_SS_1_2

Grid Ref: 273998, 208280

Map Name: County Series

Map date: 1948

Scale: 1:10,560

Printed at: 1:10,560

Surveyed 1876 Surveyed 1876 Revised 1948 Revised 1948 Edition N/A Edition N/A Copyright N/A Copyright N/A Levelled N/A Levelled N/A Surveyed 1877 Surveyed 1877 Revised 1948 Revised 1948 Edition N/A Edition 1948 Copyright N/A Copyright N/A Levelled N/A Levelled N/A



Produced by Groundsure Insights www.groundsure.com



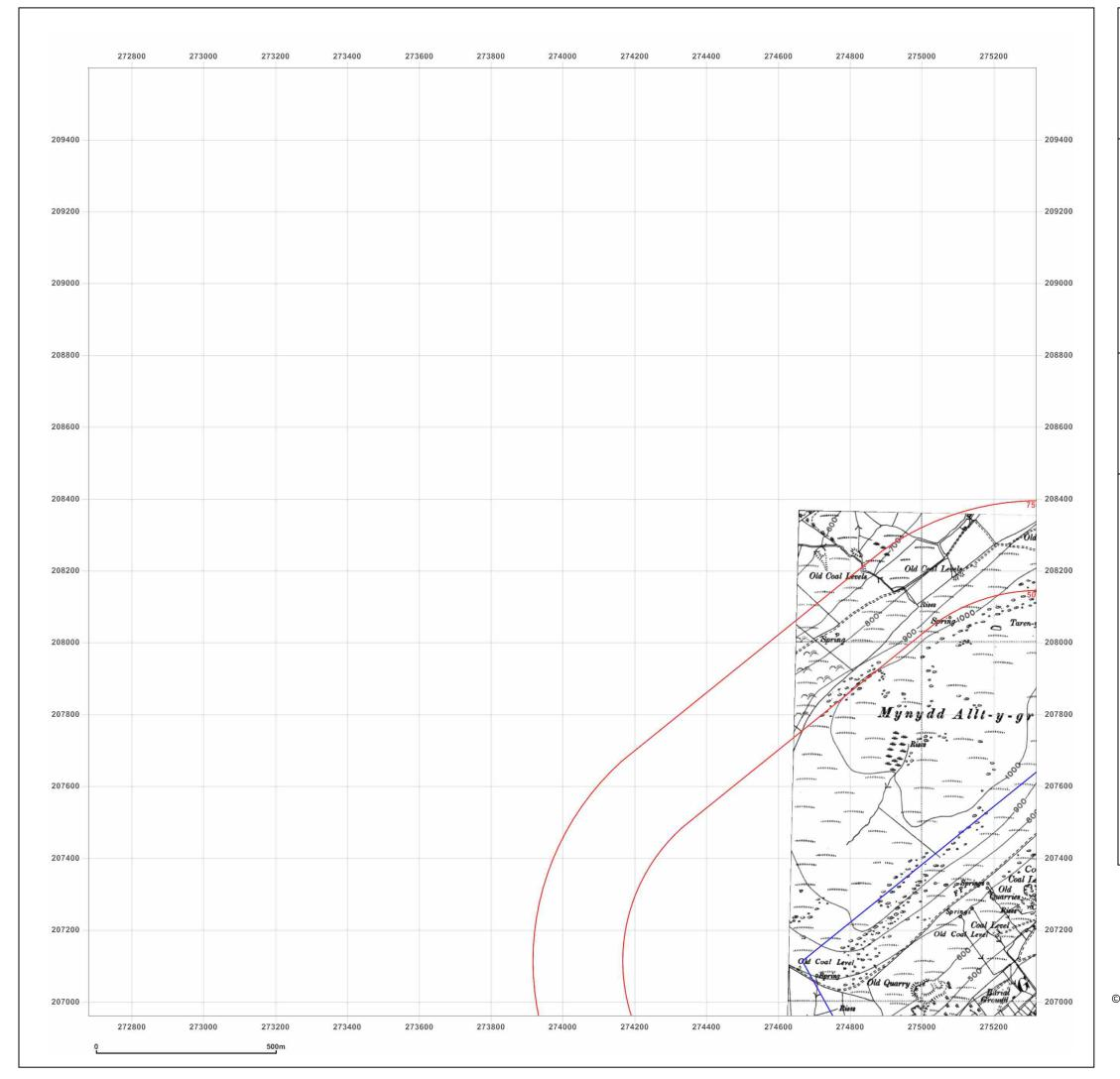
Supplied by:

http://www.earthsciencepartnership.co.uk enquiries@earthsciencepartnership.com

© Crown copyright and database rights 2018 Ordnance Survey 100035207

Production date: 30 October 2019

Map legend available at:





GRAIG ROAD, GODRE'R GRAIG, SA9 2NY

Client Ref: 7234e02_Godre_r_Graig_PO8543_BC

Report Ref: ESP-6431559_SS_1_2 273998, 208280 **Grid Ref:**

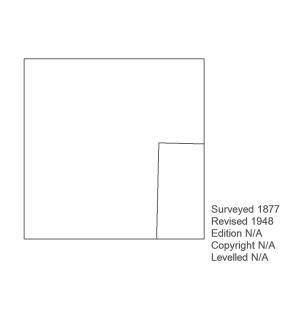
Map Name: County Series

Map date: 1948

Scale:

1:10,560

Printed at: 1:10,560





Groundsure Insights www.groundsure.com



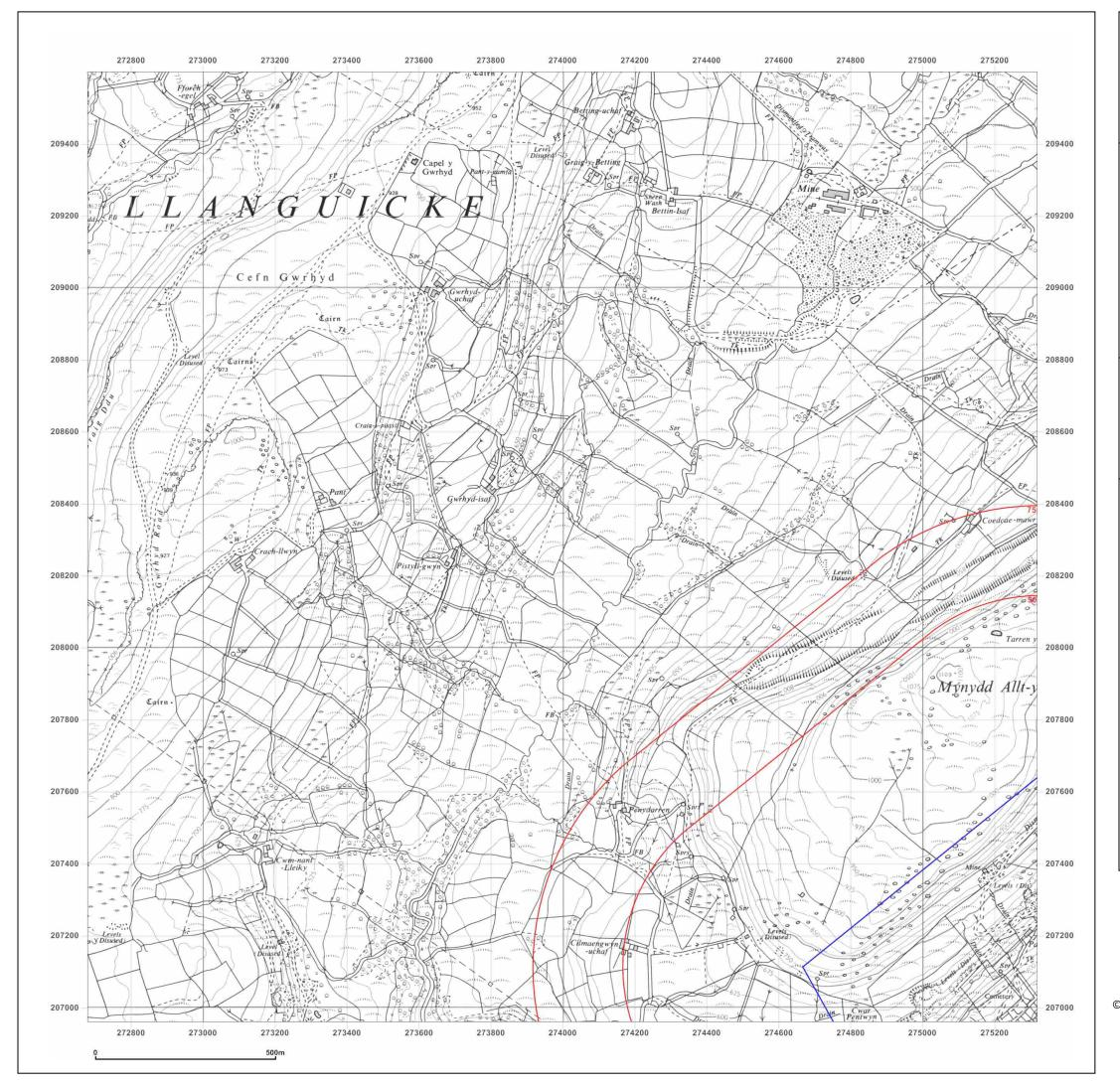
Supplied by:

http://www.earthsciencepartnership.co.uk enquiries@earthsciencepartnership.com

© Crown copyright and database rights 2018 Ordnance Survey 100035207

Production date: 30 October 2019

Map legend available at:





GRAIG ROAD, GODRE'R GRAIG, SA9 2NY

Client Ref: 7234e02_Godre_r_Graig_PO8543_BC


Report Ref: ESP-6431559_SS_1_2 **Grid Ref:** 273998, 208280

Map Name: Provisional

Map date: 1964-1965

Scale: 1:10,560

Printed at: 1:10,560





Produced by Groundsure Insights www.groundsure.com



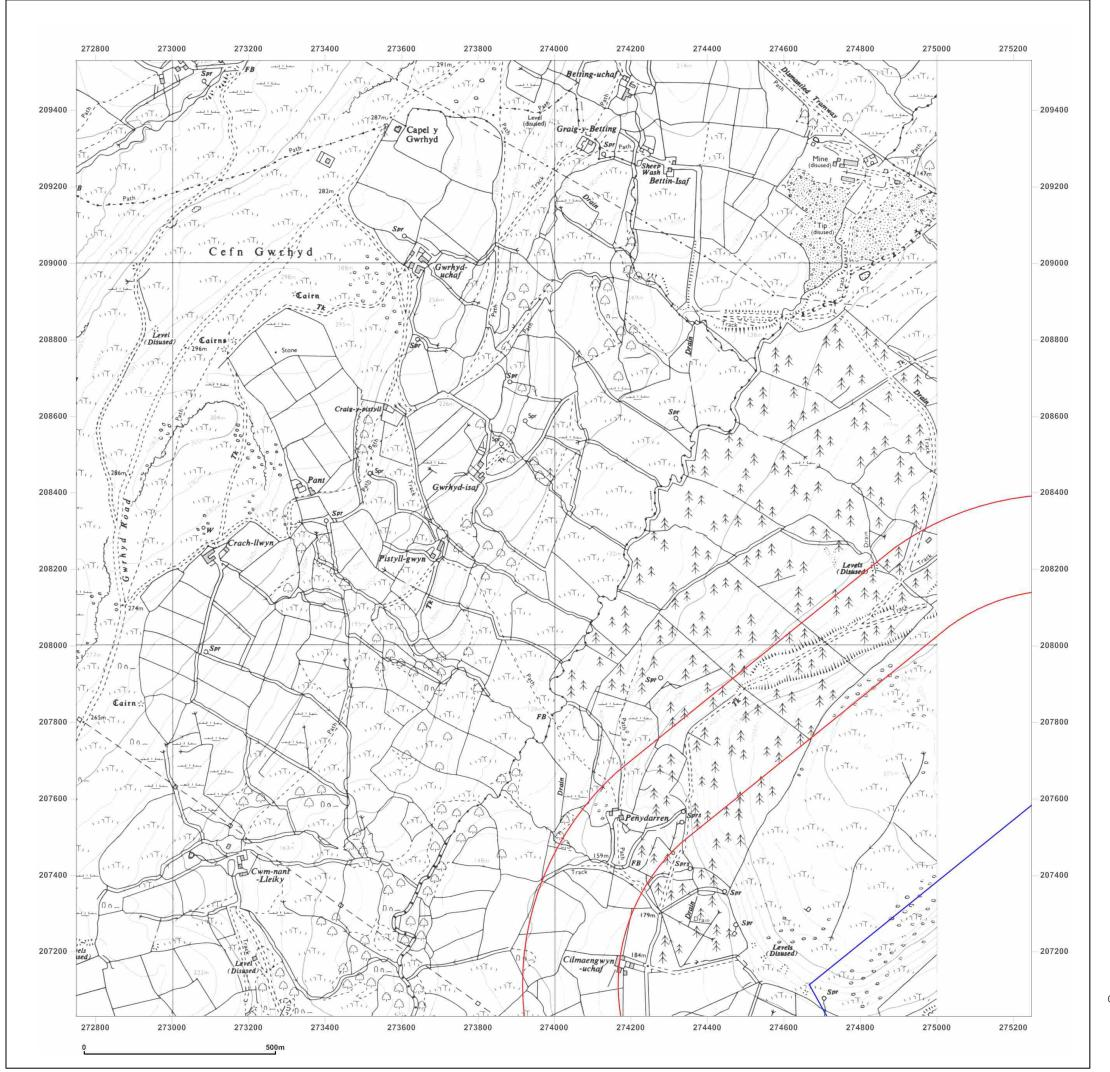
Supplied by:

http://www.earthsciencepartnership.co.uk enquiries@earthsciencepartnership.com

© Crown copyright and database rights 2018 Ordnance Survey 100035207

Production date: 30 October 2019

Map legend available at:





GRAIG ROAD, GODRE'R GRAIG, SA9 2NY

Client Ref: 7234e02_Godre_r_Graig_PO8543_BC

Report Ref: ESP-6431559_SS_1_2 **Grid Ref:** 273998, 208280

Map Name: National Grid

Map date: 1990

Scale: 1:10,000

Printed at: 1:10,000

Surveyed 1983
Revised 1990
Edition N/A
Copyright N/A
Levelled N/A



Produced by Groundsure Insights www.groundsure.com



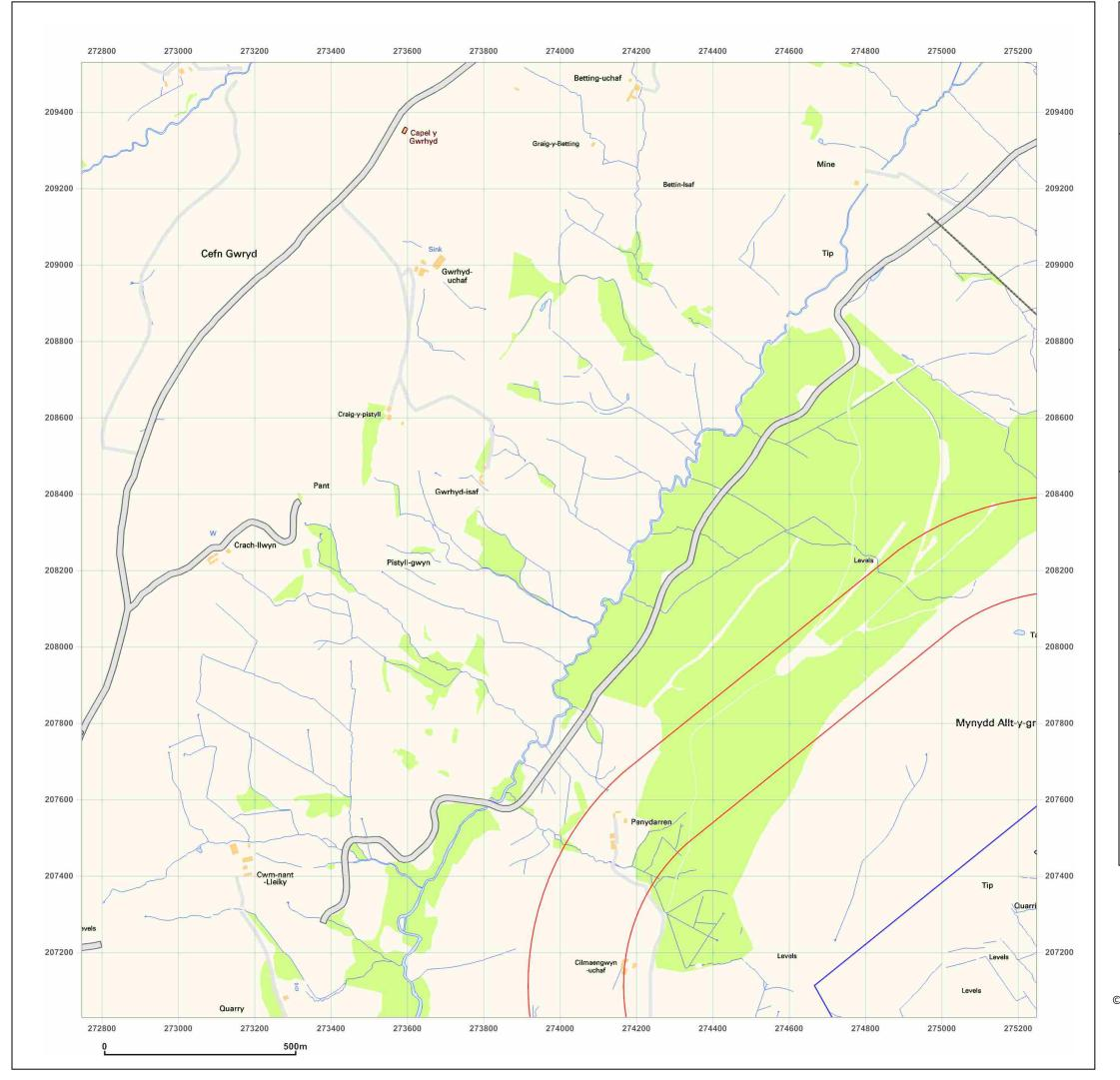
Supplied by:

http://www.earthsciencepartnership.co.uk enquiries@earthsciencepartnership.com

© Crown copyright and database rights 2018 Ordnance Survey 100035207

Production date: 30 October 2019

Map legend available at:





GRAIG ROAD, GODRE'R GRAIG, SA9 2NY

 Client Ref:
 7234e02_Godre_r_Graig_PO8543_BC

 Report Ref:
 ESP-6431559_SS_1_2


Grid Ref: ESP-6431559_SS_1_2 **Grid Ref:** 273998, 208280

Map Name: National Grid

Map date: 2001

Scale: 1:10,000

Printed at: 1:10,000





Produced by Groundsure Insights www.groundsure.com



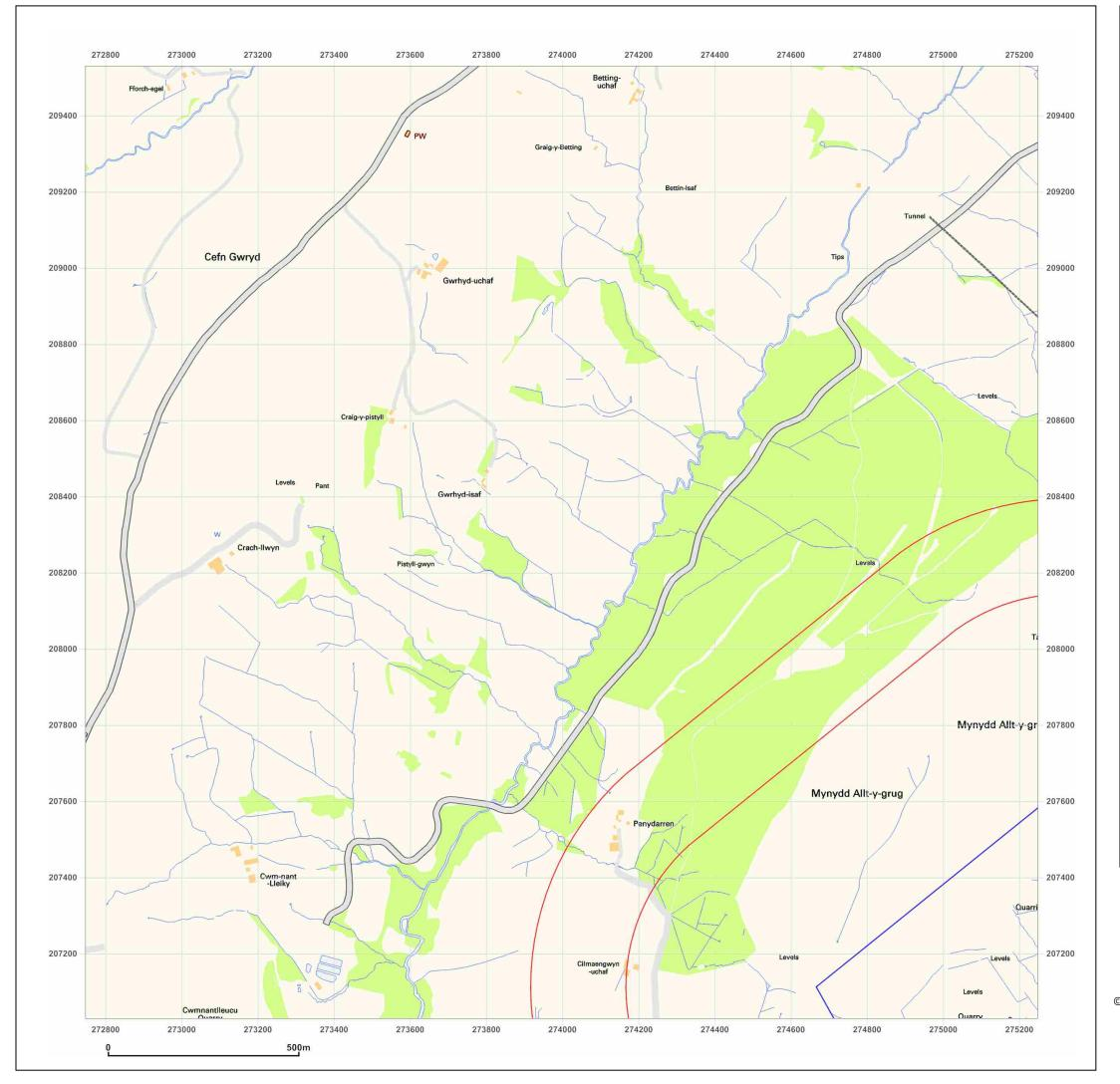
Supplied by:

http://www.earthsciencepartnership.co.uk enquiries@earthsciencepartnership.com

© Crown copyright and database rights 2018 Ordnance Survey 100035207

Production date: 30 October 2019

Map legend available at:





GRAIG ROAD, GODRE'R GRAIG, SA9 2NY

 Client Ref:
 7234e02_Godre_r_Graig_PO8543_BC

 Report Ref:
 ESP-6431559_SS_1_2


273998, 208280 **Grid Ref:**

Map Name: National Grid

2010 Map date:

1:10,000 Scale:

Printed at: 1:10,000





Groundsure Insights www.groundsure.com



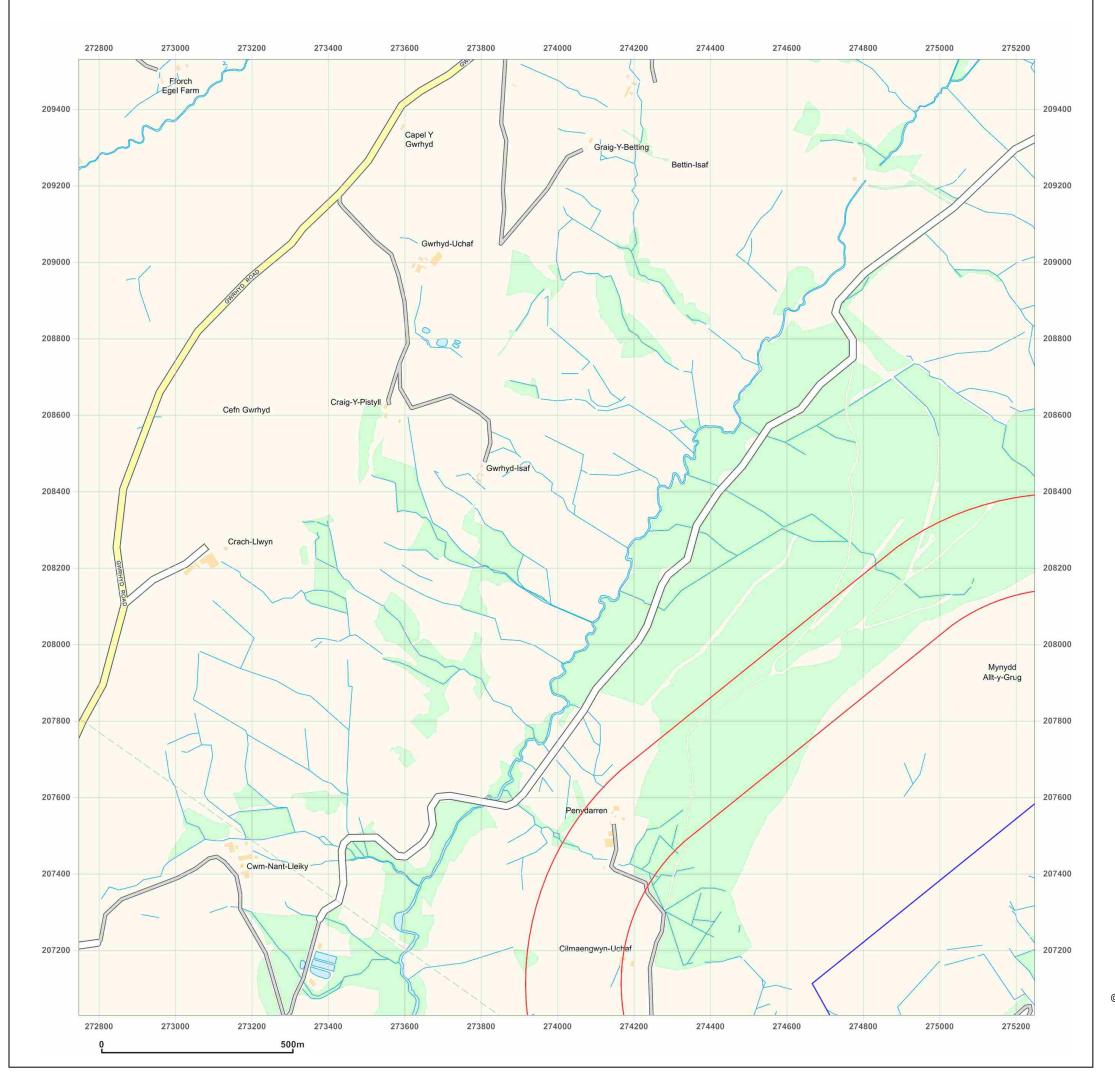
Supplied by:

http://www.earthsciencepartnership.co.uk enquiries@earthsciencepartnership.com

© Crown copyright and database rights 2018 Ordnance Survey 100035207

Production date: 30 October 2019

Map legend available at:





GRAIG ROAD, GODRE'R GRAIG, SA9 2NY

 Client Ref:
 7234e02_Godre_r_Graig_PO8543_BC

 Report Ref:
 ESP-6431559_SS_1_2


273998, 208280 **Grid Ref:**

Map Name: National Grid

Map date: 2019

1:10,000 Scale:

Printed at: 1:10,000





Groundsure Insights www.groundsure.com



Supplied by: http://www.earthsciencepartnership.co.uk enquiries@earthsciencepartnership.com

© Crown copyright and database rights 2018 Ordnance Survey 100035207

Production date: 30 October 2019

Map legend available at: